

xlinks.co

XLINKS' MOROCCO-UK POWER PROJECT

Consultation Report


Annex C: SoCC development, publication and compliance Appendices C-1 to C-4

Document Number: 5.2

PINS Reference: EN10164/APP/5.2 Section 37(3)(c) Planning Act 2008 APFP Regulations: Regulation 5(2)(q)

November 2024

For Issue



XLINKS' MOROCCO – UK POWER PROJECT

Document status					
Version	Purpose of document	Authored by	Reviewed by	Approved by	Review date
For Issue	Application	SEC Newgate UK	Xlinks 1 Ltd	Xlinks 1 Ltd	November 2024

Prepared by: Prepared for:

SEC Newgate UK Ltd Xlinks 1 Limited

Contents

1	DRAFT STATEMENT OF COMMUNITY CONSULTATION	1
2	LETTERS TO LOCAL AUTHORITIES CONSULTING THEM ON THE DRAFT STATEMENT OF COMMUNITY CONSULTATION	2
	2.1 Devon County Council	
	2.2 Torridge District Council	
	2.3 North Devon Council	3
3	LOCAL AUTHORITY RESPONSES TO CONSULTATION ON THE DRAFT STATEMENT OF COMMUNITY CONSULTATION	4
	3.1 Devon County Council	
	3.2 North Devon Council	
4	REGARD HAD TO LOCAL AUTHORITY RESPONSES TO THE DRAFT STATEMENT OF COMMUNITY CONSULTATION	6

1 DRAFT STATEMENT OF COMMUNITY CONSULTATION

This is inserted overleaf.



Xlinks Morocco-UK Power Project Statement of Community Consultation

DRAFT FOR LOCAL AUTHORITY CONSULTATION

25 April 2024

Introduction

Overview

Xlinks 1 Ltd ('Xlinks') is inviting feedback from the local community on its proposals for the Xlinks Morocco-UK Power Project, which will connect into the National Grid at Alverdiscott substation in Devon, as part of a public consultation from START DATE to END DATE.

What is this document?

This document, known as a Statement of Community Consultation (SoCC), sets out how we plan to consult with the local community. It includes details on:

- The proposed development and developer information
- The planning process
- Our approach to community consultation
- What we will be consulting on
- · Who we will be consulting
- How we will consult the local community
- How we will publicise the consultation
- The consultation arrangements
- · What we will do with feedback from the consultation

Why are we publishing this document?

The project is a Nationally Significant Infrastructure Project (NSIP) for the purposes of the Planning Act 2008 and requires consent from the Secretary of State for Energy Security and Net Zero via a Development Consent Order (DCO). We have therefore published this document, in line with the requirements of section 47 of that Act and regulation 12 of the Infrastructure Planning (Environmental Impact Assessment) Regulations 2017, to help people understand how we will seek their views on the project. We very much want feedback from the local community on our proposals and this document sets out the different ways you can find out more and respond.

Commented [D1]: Currently planned for 16 May - 27 June 2024 or equivalent 6 week period

1



The Applicant

About us

Xlinks is the company behind the Xlinks Morocco-UK Power Project. We are a private business, headquartered in the UK and made up of team of power industry leaders driven by an ambition to change the way we think about low carbon energy. Our team includes the technical and project leads who delivered the North Sea Link, currently the longest subsea interconnector in the world.

About the Xlinks Morocco-UK Power Project

The Xlinks Morocco-UK Power Project will be a new electricity generation facility entirely powered by solar and wind energy combined with a battery storage facility. Located in Morocco's renewable energy rich region of Guelmim Oued Noun, it will be connected exclusively to Great Britain via 3,800km HVDC sub-sea cables.

This "first of a kind" project will generate 11.5GW of zero carbon electricity from the sun and wind to deliver 3.6GW of reliable energy for an average of 20+ hours a day. This is enough to provide low-cost, clean power to over 7 million British homes. Once complete, the project will be capable of supplying 8 percent of Great Britain's electricity needs.

Alongside the consistent output from its solar panels and wind turbines, an onsite 22GWh/5GW battery facility will provide sufficient storage to reliably deliver, a dedicated, near-constant source of flexible and predictable clean energy for Great Britain, designed to complement the renewable energy already generated across the UK.

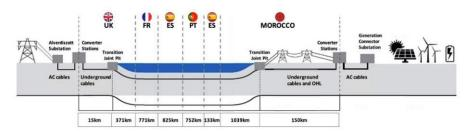


Figure 1: Overview of the Xlinks Morocco-UK Power Project

2



Within the UK, the project comprises:

- Two bundled pairs of High Voltage Direct Current (HVDC) marine cables laid in two trenches, one trench per bundle, on the seabed for approximately 391km within UK.
- Landfall at Cornborough Range, approximately 2.5km south of Westward Ho! and 4km west of Bideford, comprising the landing point for the offshore HVDC cables and buried transition joint bay on land, near to the shore, where offshore cables are joined to the onshore HVDC cables; and ducts installed below the shoreline into the seabed below mean low water.
- Two converter stations to convert electricity from Direct Current (DC) to Alternating Current (AC) electricity proposed on land immediately to the west of Alverdiscott 400KV substation, which will be screened from view by cut and fill earthworks and comprehensive landscaping. These will be connected to the landfall point by approximately 14km of onshore HVDC cables from landfall to two converter stations.
- AC cables from the converter stations to the new equipment proposed to be built by National Grid
 within the curtilage of its Alverdiscott 400 KV substation for onward connection to the GB high
 voltage electricity transmission network.

It is these parts of the project that form part of the DCO application and which we are consulting upon.

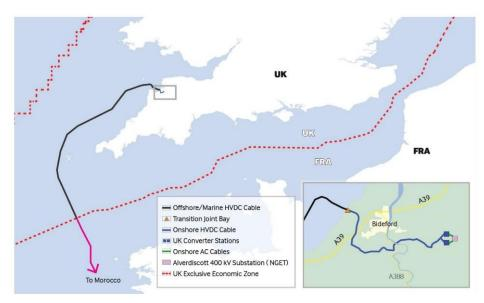


Figure 2: The UK elements of the project

The project design presented through this consultation has been informed by two previous rounds of public consultation, in November 2022 and April-May 2023. Changes made in response to feedback from the community included moving the converter station site to the Old Webbery Showground and diverting the cable route to the west of Abbotsham.



The planning process

Why is the project an NSIP?

The Secretary of State for Energy Security and Net Zero directed in September 2023 that the project should be considered as a Nationally Significant Infrastructure Project. This was because:

- The 3.6 Gigawatts (GW) of low carbon electricity it would deliver to the UK's grid could improve the security and diversity of the UK's electricity supply.
- It could play an important role in enabling an energy system that meets the UK's commitment to reduce carbon emissions and the Government's objectives to create a secure, reliable and affordable energy supply for consumers.
- Progressing the development as an NSIP would provide the certainty of a single, unified consenting
 process and fixed timescales.

Unlike planning applications, which are considered by local authorities, DCO applications are made to the Planning Inspectorate (PINS). This independent body administers the application process on behalf of the relevant Secretary of State – who makes the final decision on the application.

For the project, the decision will be made by the Secretary of State for Energy Security and Net Zero.

PINS has produced a guide to the application process for members of the public. This is available on its website: https://infrastructure.planninginspectorate.gov.uk/wp-content/uploads/2013/04/Advice-note-8.0.pdf

Figure 3 shows each stage of the planning process for NSIPs.

Figure 3: the planning process for NSIPs





The Planning Act 2008 and consultation

NSIPs are governed by a fixed, statutory process, which requires us to:

- Consult with persons with specified interests in the land to which the project relates, and certain bodies as prescribed under section 42 of the Planning Act 2008.
- Consult the local community under section 47 of the Planning Act 2008.
- Publicise the proposals locally and nationally under section 48 of the Planning Act 2008.

This means we are following a well-established and clear process to develop our proposals. This provides a fixed role for local authorities, including reviewing and commenting on this SoCC and responding to our proposals as a statutory consultee.

We will meet these requirements for consultation by holding what is known as a statutory consultation. We are publishing this document before the statutory consultation to help local people understand how they can find out more and share their views. We will use the feedback that we receive during the statutory consultation to help us develop our final proposals for the project, before submitting our DCO application.

As part of our DCO application, we will submit a Consultation Report detailing our approach to consultation, the feedback that we received during the statutory consultation, and how we have had regard to it. This means we will explain how we have considered feedback – either to update our proposals or to explain where this has not been appropriate.

When considering our DCO application, the Secretary of State will consider whether the consultation that we have undertaken has been adequate, including whether we have had due regard to consultation feedback.

Environmental Impact Assessment (EIA)

The project counts as EIA development for the purposes of the Infrastructure Planning (Environmental Impact Assessment) Regulations 2017 and so we are also carrying out an EIA in line with these. This involves assessing any likely significant environmental effects from our proposals and, where appropriate, proposing mitigation. We have already sought advice from PINS and stakeholders on how we should assess potential environmental impacts from the project. PINS has set out the results of this process in a document called a Scoping Opinion. This is available online at the following location:

https://infrastructure.planninginspectorate.gov.uk/wp-

 $\underline{content/ipc/uploads/projects/EN010164/EN010164-000008-EN010164-Scoping\%20Opinion.pdf}$

As part of the statutory consultation, we will share preliminary findings of our EIA and our initial proposals for mitigation through a document called a Preliminary Environmental Information Report (PEIR). The PEIR will be publicised and consulted upon during the statutory consultation in the same way described in this document for the other consultation materials included in that consultation.

Following the consultation, we will finalise our assessments and report on them in a document called an Environmental Statement (ES). This will form part of our DCO application.



Find out more

You can find more information about the Planning Act 2008, PINS and its role and how to participate in the DCO process on the PINS National Infrastructure Planning website: https://infrastructure.planninginspectorate.gov.uk/, or by calling PINS on 0303 444 5000.



Consulting the community

Overview of the consultation

We are inviting the community living in the vicinity of the project to take part in the statutory consultation and provide feedback on our proposals. Through consultation, we want to:

- Ensure that those potentially affected by our proposals have ample opportunity to understand them and provide their views.
- Gain useful feedback on the project which will help improve our design and EIA process.
- Comply with the requirements set by the Planning Act 2008 for projects of this type.

In this period of statutory public consultation, we will make information about our plans available, including details of our advanced design proposals. This will be an opportunity for members of the community to influence the project by submitting feedback.

Developing our approach to consultation

We have already consulted extensively with the community on our plans for the Xlinks Morocco-UK Power Project. This has included two rounds of consultation already, in November 2022 and March-April 2023.

These have informed the approach to consultation set out in this document, by:

- Highlighting key local stakeholders, including residents.
- Establishing the most appropriate locations to hold public consultation events.
- Identifying the issues of most concern to residents and interested parties.

In addition, we have consulted with Torridge District Council and Devon County Council as host authorities as defined by section 43(1) of the Planning Act 2008 on the development of this SoCC. We have also sought views from North Devon Council given the proximity of parts of the project to its administrative area.

Table 1 below summarises comments received from these authorities through the consultation and how we have had regard to them in developing the SoCC.

Table 1: Regard had to local authority comments on the draft SoCC

Issue raised	Regard had
The use of diagrams, maps etc in the SoCC and future consultation documents to establish the context of the proposal and the NSIP process is encouraged.	Diagrams are included at figures 1, 2 and 3 in this document to explain the planning process and the proposals. Further use will be made throughout consultation materials.
It is recommended that Table 3 is edited to	Table 3 has been updated to reflect this
show Zone 2 as receivers on newsletters.	comment.
Table 3 should be clearer that more than	Table 3 has been updated to reflect this
one exhibition is planned.	comment

8



Direct engagement is offered to community	Yes – Table 3 has been updated to reflect
and voluntary organisations, should parish	this comment.
councils within Zones 1 & 2 also be offered	
direct engagement?	
The SoCC should be clearer about the	These are places in and around
purpose of deposit points.	consultation zones 1 and 2 where
	consultation documents will be made
	available to view. The language in the
	section on consultation materials and
	around the list of deposit points has been
	updated to make this clear.
The use of social media should be	Table 3 has been updated to make it clear
considered to publicise and attract	that the consultation will be publicised
engagement with the project – at present,	through social media advertising.
the statement only looks to utilise social	
media platforms of other organisations	
More detail should be provided on how	Additional detail has been provided in the
Xlinks will respond to consultation	section above on the Planning Act 2008 and
feedback.	consultation.
More detail should be provided on the	We have shared a list of seldom heard
seldom heard groups that will be consulted.	groups proposed to be consulted with
This should include local authority	Torridge District Council, Devon County
economic development teams.	Council and North Devon Council. This
	includes local authority economic
	development teams.
Consultation could inform legacy points for	This is agreed and considered to be within
the project.	the scope of 'short and long term effects'
	set out in the 'What will we be consulting
	on?' section below.

What will we be consulting on?

During the statutory consultation, we will be asking for views on:

- The project.
- The short-term and long-term effects of the project including:
 - $\circ \quad \text{Construction impacts}.$
 - o Environmental impacts.
 - $\circ \quad \text{Operational impacts}.$
- The Preliminary Environmental Information Report.

Who will we consult?

We will consult widely in accordance with this SoCC and encourage participation in the consultation from any person or group who is interested in the project within the geographic areas set out in Table 2 below.



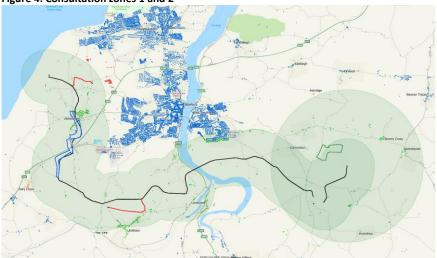
We have defined a series of 'zones of consultation' for publicising the consultation directly to the local community for the purposes of section 47 of the Planning Act 2008. This recognises that the levels of potential impact and interest are likely to vary with geography. We will use different consultation techniques within each zone.

These zones are set out in Table 2 below alongside a map of the zone 1 and 2 consultation area in Figure 4.

Table 2: Zones of consultation

Zone	Definition	
1	People living and working within an area of 1.5 miles from the	
	converter station site.	
2	People living and working within an area of 0.5 miles from the	
	onshore cable route from the converter stations to landfall.	
3	People living and working in the administrative areas of Torridge	
	District Council, Devon County Council and North Devon Council	
	outside of zones 1 and 2.	
4	People with an interest in the offshore parts of the project.	

Figure 4: Consultation zones 1 and 2



We will also continue our engagement and consult with a range of statutory consultees as set out by section 42 and section 48 of the Planning Act 2008 and regulation 13 of the EIA Regulations.



How will we consult?

We will use a range of techniques to consult the community, which will be guided by the zones of consultation. These are designed to allow people with different needs across the community to take part in the consultation in a way that is convenient to them. These are set out in Table 3 below.

Table 3: Consultation publicity and techniques

How we will publicise the consultation	Zone	Zone	Zone 3	Zone 4
Musting to all addresses within the Tana	1	2		
Writing to all addresses within the zone	V	<u> </u>		
Writing to elected representatives, parish and town councils	*	•		
and community groups within the zone with details of the consultation				
Sharing a poster with consultation details with parish councils	*	*		
and community groups within the zone				
Writing to the Leader and Chief Executive of local authorities within the zone				
Publicising the consultation in the North Devon Gazette, Devon Live and Fishing News	•	•	>	•
Publicising the consultation via regional and local broadcasters	~	~	~	~
including BBC Radio Devon				
Advertising the consultation online and through social media	✓	V	~	~
advertising				
How we will consult				
Sending a newsletter summarising the project and how to take	~	~		
part in the consultation				
Holding public exhibitions at the venues listed in Table 4 below	~	V		
in or close to the zone				
Providing copies of consultation materials for review at the	~	~		
locations ('deposit points') listed in Table 5 below and online				
via a dedicated page on the project website				
Contacting parish and town councils, community and voluntary	~	~		
organisations within the zone to offer direct engagement				
Inviting elected representatives to take part in briefings	✓	✓	✓	
Publication of consultation information online at a dedicated	~	Y	~	~
project page on the project website				
Inviting enquiries and responses online through the	~	~	~	~
consultation website, by freephone, freepost or email				
Hosting a minimum of one webinar about the proposals online	~	V	~	~
during the consultation period				
Holding a minimum of one public consultation event regarding				~
the offshore elements of the proposals in Bideford				

Changes to consultation arrangements

It may be necessary to publicise changes to specific consultation arrangements during the consultation period – for example, should we need to provide updated information about the timing or venue for a



consultation event. If this is the case, we will publicise the change in arrangements using the methods set out for the relevant consultation zone in Table 3.

Consultation materials

We will produce a range of materials providing information as part of the consultation:

- A consultation newsletter.
- A consultation booklet.
- A consultation questionnaire.
- Information boards (for public exhibitions).
- A presentation to be delivered online as part of the webinar.
- Plans and maps showing the project.
- A Preliminary Environmental Information Report.

Copies of consultation information will be made available for review free of charge online at the consultation page on the project website and at publicly accessible locations in consultation zones 1 and 2 ('deposit points'), as well as on a USB key on request. Hard copies of the newsletter and consultation booklet will also be made available on request using the contact details in this document.

Collection of feedback

To capture participants' feedback, we will produce a consultation questionnaire inviting comments on the different elements of the project. It will be available online through the consultation page on the project website, at consultation events and at deposit points. Consultees will be able to respond during the consultation period by completing a questionnaire online or returning a completed questionnaire using the contact details set out in this document. Pre-addressed Freepost envelopes will also be made available on request.

Seldom heard audiences

It is important to ensure that consultation is inclusive and enables participation from a wide range of audiences, including those who are seldom heard in public consultation such as young people, people with disabilities and those for whom English is not a first language. We will do this by:

- Making provision for people who do not have access to the internet through the consultation programme. This includes the public exhibitions.
- Choosing accessible venues for public information points and the public exhibitions.
- Producing our consultation materials in accessible formats on request.
- Contacting community and voluntary organisations including parish and town councils and schools
 within consultation zones 1 and 2 to offer direct engagement and sharing a consultation
 information pack designed to support them in promoting consultation through their own existing
 communication channels such as social media feeds.
- Providing a variety of communication channels including a Freephone number, email address and Freepost address for those seeking information.



Consultation arrangements

How to take part in the consultation

The statutory public consultation on the project will take place between START DATE and FINISH DATE.

Consultees can find out more by:

- Contacting us on hello@xlinks.co or 01271 268830
- Attending a public exhibition at the following dates and times:

Table 4: Exhibition venues

Venue	Date and time
Caddsdown Business Centre, Caddsdown Industrial	TBC
Park, Clovelly Rd, Bideford EX39 3BE	
Huntshaw Parish Hall, Huntshaw, Torrington EX38	TBC
7HH	
Alverdiscott Village Hall, Stoney Cross, Bideford	TBC
EX39 4PZ	
Pollyfield Community Centre, Avon Rd, Bideford	TBC
EX39 4BL	
Abbotsham Village Hall, Abbotsham, Bideford EX39	TBC
5AP	

- Attending a webinar at the following date and time: TBC
- Reading a newsletter summarising our proposals. We will send a copy of the newsletter to all addresses in consultation zones 1 and 2. The letter will also be available from a dedicated project page on the project and on request.
- Reading a consultation booklet summarising our proposals, the PEIR and other consultation documents by going to the dedicated consultation page on the project website (www.xlinks.co/devon) and the following deposit points in the local area:

Table 5: Deposit points

Venue
Bideford Library, Arts Centre, The Quay, Bideford
EX39 2EY
Huntshaw Parish Hall, Huntshaw, Torrington EX38
7HH
Alverdiscott Village Hall, Stoney Cross, Bideford
EX39 4PZ
Abbotsham Village Hall, Abbotsham, Bideford EX39
5AP
Devon Mobile Library



Details of opening hours when documents will be able to view at locations in the local area will be available on our website and in the consultation newsletter. Should deposit points be unavailable through circumstances beyond our control, we will consider making alternative arrangements.

Copies of consultation documents on USBs will be made available free of charge, one per household. Hard copies of the consultation booklet, consultation questionnaire and consultation newsletter will also be available on request.

Responding to the consultation

We welcome feedback on our proposals for the project. Anyone can share their views by:

Completing a consultation questionnaire online at our website.

- Returning a questionnaire to Xlinks Morocco-UK Power Project consultation, FREEPOST SEC NEWGATE UK LOCAL or hello@xlinks.co
- Submitting their comments by email to hello@xlinks.co or in writing to the above Freepost address.

Responses must be received by the consultation deadline of 23:59 on END DATE.

How we will consider the responses

Following the statutory consultation, we will consider all the views that we receive and continue to develop our design for the project ahead of submitting our DCO application to the Secretary of State. Our DCO application will include a Consultation Report setting out how we have had regard to all responses received.

Any comments received will be collected and processed by Xlinks and its appointed agents in accordance with its privacy policy: https://xlinks.co/privacy-policy/ and the relevant data protection legislation. However, please be aware that responses will be used in connection with the application and that copies may be made available in due course to the Secretary of State, PINS and made public. PINS has also published details of how it manages comments received in a Privacy Notice available on its website: https://assets.publishing.service.gov.uk/government/uploads/system/uploads/attachment_data/file/8796 04/Privacy_Notice_Final_15042020.pdf

Further consultation (if applicable)

If, following the statutory consultation, we consider it to be necessary to undertake further targeted statutory consultation, this would be undertaken, so far as relevant and proportionate, in accordance with the principles and methods set out in this SoCC.

Further information

For further information, please contact us on:

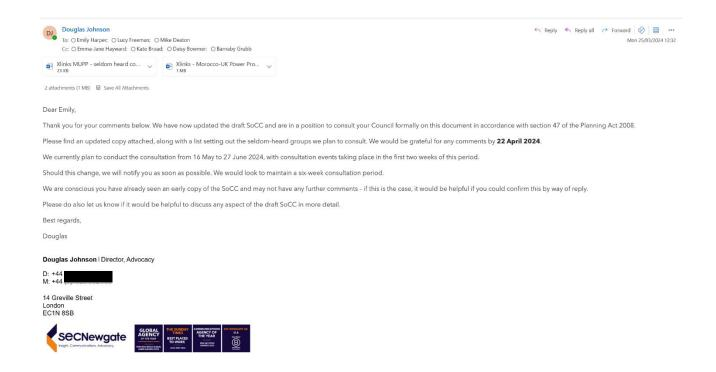
Post: Xlinks Morocco-UK Power Project consultation, FREEPOST SEC NEWGATE UK LOCAL Email: hello@xlinks.co



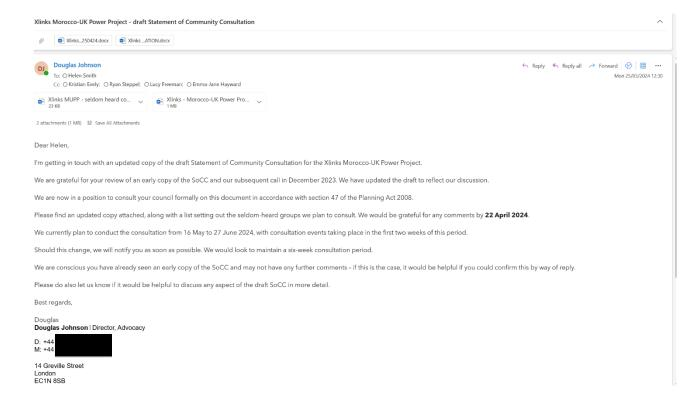
Phone: 01271 268830

2 LETTERS TO LOCAL AUTHORITIES CONSULTING THEM ON THE DRAFT STATEMENT OF COMMUNITY CONSULTATION

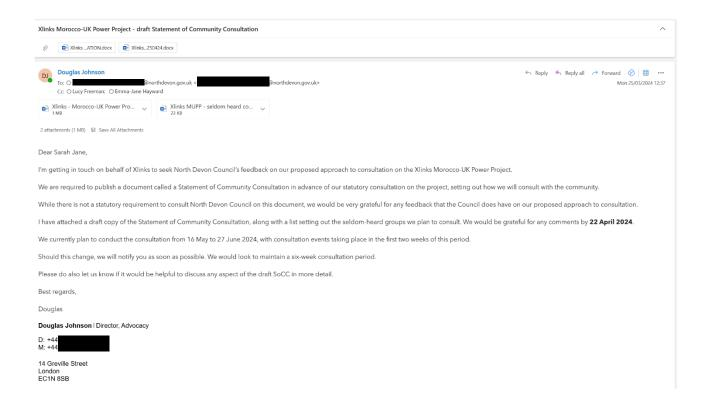
2.1 Devon County Council



2.2 Torridge District Council



2.3 North Devon Council

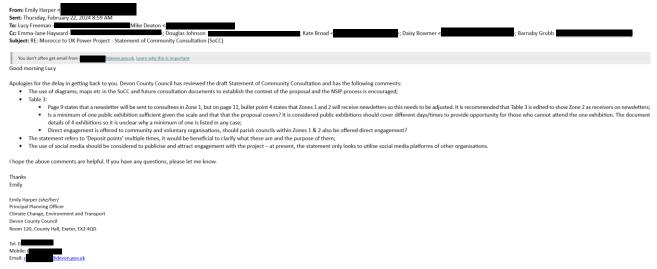


Xlinks' Morocco-UK Power Project – Consultation Report Annex C

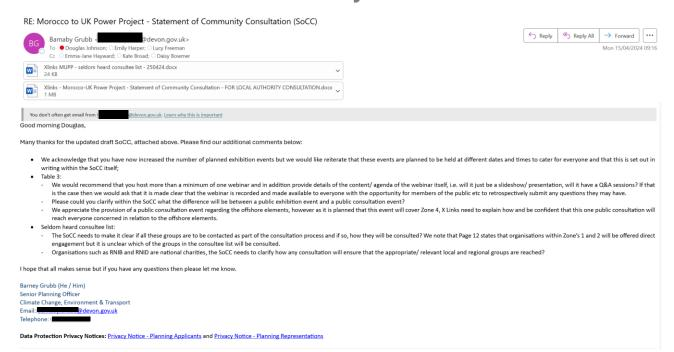
3 LOCAL AUTHORITY RESPONSES TO CONSULTATION ON THE DRAFT STATEMENT OF COMMUNITY CONSULTATION

3.1 Devon County Council

3.1.1 Comments on pre-consultation early draft of the Statement of Community Consultation



3.1.2 Comments on consultation version of the draft Statement of Community Consultation



Xlinks' Morocco-UK Power Project – Consultation Report Annex C

3.2 North Devon Council



4 REGARD HAD TO LOCAL AUTHORITY RESPONSES TO THE DRAFT STATEMENT OF COMMUNITY CONSULTATION

4.1.1 Regard had to comments on pre-consultation early draft of the Statement of Community Consultation

Local authority	Issue raised	Regard had
Devon County Council	The use of diagrams, maps etc in the SoCC and future consultation documents to establish the context of the proposal and the NSIP process is encouraged.	Diagrams are included at figures 1, 2 and 3 in the SoCC to explain the planning process and the proposals. Further use will be made throughout consultation materials.
Devon County Council	It is recommended that Table 3 is edited to show Zone 2 as receivers on newsletters.	Table 3 was updated to reflect this comment.
Devon County Council	Table 3 should be clearer that more than one exhibition is planned.	Table 3 was updated to reflect this comment
Devon County Council	Direct engagement is offered to community and voluntary organisations, should parish councils within Zones 1 & 2 also be offered direct engagement?	Yes – Table 3 was updated to reflect this comment.
Devon County Council	The SoCC should be clearer about the purpose of deposit points.	These are places in and around consultation zones 1 and 2 where consultation documents will be made available to view. The language in the section on consultation materials and around the list of deposit points has been updated to make this clear.
Devon County Council	The use of social media should be considered to publicise and attract engagement with the project – at present, the statement only looks to utilise social media platforms of other organisations	Table 3 was updated to make it clear that the consultation will be publicised through social media advertising to attract engagement with the consultation.
Torridge District Council	More detail should be provided on how Xlinks will respond to consultation feedback.	Additional detail was provided in pages 8 and 9 of the SoCC on the Planning Act 2008 and consultation.

Devon County Council and Torridge District Council	the seldom heard groups that will be	The Applicant shared a list of seldom heard groups proposed to be consulted with Torridge District Council, Devon County Council and North Devon Council. This includes local authority economic development teams.
Torridge District Council	Consultation could inform legacy points for the project.	This was agreed and considered to be within the scope of 'short and long term effects' set out in the 'What will we be consulting on?' section below.

4.1.2 Regard had to comments on consultation version of the draft Statement of Community Consultation

Council	Comment	Regard had
Devon County Council	We acknowledge that you have now increased the number of planned exhibition events but we would like reiterate that these events are planned to be held at different dates and times to cater for everyone and that this is set out in writing within the SoCC itself	The Applicant included scheduled times for events in the published SoCC. These were at different times and dates.
Devon County Council	webinar and in addition provide details of the content/ agenda of the webinar itself, i.e. will it just be a slideshow/ presentation, will it have a Q&A sessions? If that is	The Applicant scheduled an additional ewebinar during the consultation period. The SoCC noted that the webinars would include a presentation and a Q&A session. Contact details for questions were provided within the SoCC and on all other consultation materials. Webinars were trecorded and made available via the Applicant's website.
Devon County Council	SoCC what the difference will be between a public exhibition event	eThe Applicant included the following text in the SoCC: 'Public consultation event refers to all events taking place during the consultation, including exhibitions and webinars. Public exhibitions refers to in- person, drop-in information events.'
Devon County Council	public consultation event regarding the offshore elements,	The Applicant included the following text in the SoCC: 'We will promote this event directly to marine users by email and post, as well as publicising it in the Fishing News

XLINKS' MOROCCO – UK POWER PROJECT

event will cover Zone 4, X Links need to explain how and be confident that this one public consultation will reach everyone concerned in relation to the offshore elements was reached. Devon County Council The SoCC needs to make it clear The SoCC confirmed that the Applicant if all these groups are to be contacted as part of the consultation process and if so, how they will be consulted? We note that Page 12 states that organisations within Zone's 1 and 2 will be offered direct engagement but it is unclear which of the groups in the consultee list will be consulted. Devon County Council Organisations such as RNIB and RNID are national charities, the SoCC needs to clarify how any consultation will ensure that the appropriate/ relevant local and regional groups in regional groups in a regional groups in the consultation will ensure that the appropriate/ relevant local and regional branches of national charities. This is noted. The District Council's main concern was to ensure that consultation din't simply stop at the TDC boundary and so I am pleased to see that it doesn't. This is noted. The 1.5 mile radius around the converter station site is based on that used at the TDC bounds of the consulted, taking into account our EIA to date. North Devon Council The document also refers to using the Devon Mobile Library service but this have now been withdrawn.			
would contact the groups identified in Appendix 1 directly to invite them take part of the consultation process and if so, how they will be consulted? We note that Page 12 states that organisations within Zone's 1 and 2 will be offered direct engagement but it is unclear which of the groups in the consultee list will be consulted. Devon County Council Organisations such as RNIB and RNID are national charities, the SoCC needs to clarify how any consultation will ensure that the appropriatel' relevant local and regional groups are reached? North Devon Council The District Council's main concern was to ensure that consultation didn't simply stop at the TDC boundary and so I am pleased to see that it doesn't. North Devon Council Can you let me know why 1.5miles has been chosen to define the consultation group though please. The 1.5 mile radius around the converter station site is based on that used at previous rounds of consultation and is designed to ensure those potentially directly affected by this aspect of development are consulted, taking into account our EIA to date. North Devon Council The document also refers to using the Devon Mobile Library service but this have now been		need to explain how and be confident that this one public consultation will reach everyone concerned in relation to the	ensure that everyone concerned in relation
RNID are national charities, the SoCC needs to clarify how any consultation will ensure that the appropriate/ relevant local and regional groups are reached? North Devon Council The District Council's main concern was to ensure that consultation didn't simply stop at the TDC boundary and so I am pleased to see that it doesn't. North Devon Council Can you let me know why 1.5miles has been chosen to define the consultation group though please. The 1.5 mile radius around the converter station site is based on that used at previous rounds of consultation and is designed to ensure those potentially directly affected by this aspect of development are consulted, taking into account our EIA to date. North Devon Council The document also refers to using the Devon Mobile Library service but this have now been	Devon County Council	if all these groups are to be contacted as part of the consultation process and if so, how they will be consulted? We note that Page 12 states that organisations within Zone's 1 and 2 will be offered direct engagement but it is unclear which of the groups in the	would contact the groups identified in Appendix 1 directly to invite them take part in the consultation.
Concern was to ensure that consultation didn't simply stop at the TDC boundary and so I am pleased to see that it doesn't. North Devon Council Can you let me know why 1.5miles has been chosen to define the consultation group though please. The 1.5 mile radius around the converter station site is based on that used at previous rounds of consultation and is designed to ensure those potentially directly affected by this aspect of development are consulted, taking into account our EIA to date. North Devon Council The document also refers to using the Devon Mobile Library service but this have now been	Devon County Council	RNID are national charities, the SoCC needs to clarify how any consultation will ensure that the appropriate/ relevant local and	local and regional groups in Appendix 1 of the SoCC. This included contacting the
1.5 miles has been chosen to define the consultation group though please. 1.5 miles has been chosen to define the consultation group though please. 1.5 miles has been chosen to define the consultation group though please. 1.5 miles has been chosen to station site is based on that used at previous rounds of consultation and is designed to ensure those potentially directly affected by this aspect of development are consulted, taking into account our EIA to date. 1.5 miles has been chosen to station site is based on that used at previous rounds of consultation and is designed to ensure those potentially directly affected by this aspect of development are consulted, taking into account our EIA to date. 1.5 miles has been chosen to station site is based on that used at previous rounds of consultation and is designed to ensure those potentially directly affected by this aspect of development are consulted, taking into account our EIA to date. 1.5 miles has been chosen to define the consultation and is designed to ensure those potentially directly affected by this aspect of development are consulted, taking into account our EIA to date.	North Devon Council	concern was to ensure that consultation didn't simply stop at the TDC boundary and so I am	This is noted.
using the Devon Mobile Library Library with Northam Library. service but this have now been	North Devon Council	1.5miles has been chosen to define the consultation group	station site is based on that used at previous rounds of consultation and is designed to ensure those potentially directly affected by this aspect of development are consulted, taking into account our EIA to
	North Devon Council	using the Devon Mobile Library service but this have now been	